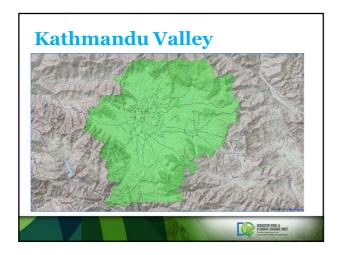


Open Cities Project Goals

- Map major points of interest and critical infrastructure in Kathmandu Valley;
- 2. Collect exposure data of schools and health facilities in the Valley;
- 3. Share this data widely through open systems;
- 4. Sensitize, train and build a community around open openstreetmap and open data in Nepal;










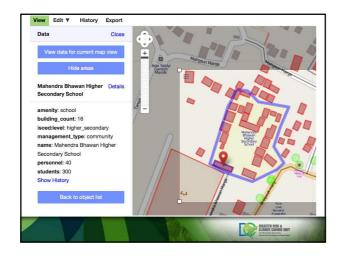


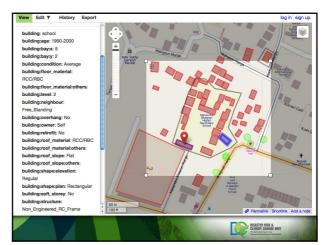




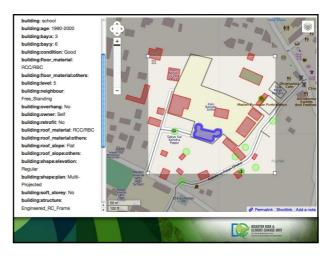


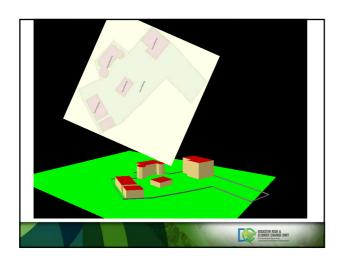














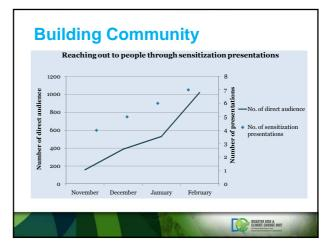
We have already surveyed and mapped 1970 schools & 142 health facilities.
 In addition, we have created 85000 building footprints.

Update: mapping & initial exposure survey of Schools in KTM Total schools mapped: 1970 Schools mapped and exposure survey completed in KTM valley: 1110 of 1799 Mapping and exposure survey completed in additional 692 schools. Includes colleges and universities. Kathmandu: 728 of 1088 Lalitpur: 169 of 396 Bhaktapur: 213 of 315 Plans to complete all schools by mid June 2013



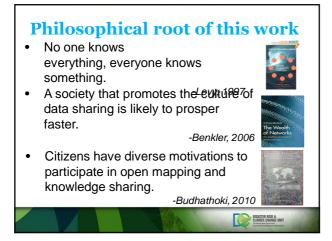








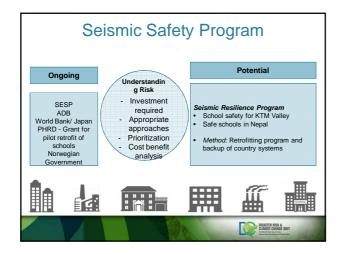















Other usage

- Geonode: Sharing & Communicating Risk Information www.geonode.com
- Serves as foundation to develop decision making tools and development of applications

